

### JRC TECHNICAL REPORT

### **Destination Earth**

Survey on "Digital Twins" technologies and activities, in the Green Deal area

Stefano NATIVI, Blagoj DELIPETREV, and Max CRAGLIA.

2020



This publication is a Technical report by the Joint Research Centre (JRC), the European Commission's science and knowledge service. It aims to provide evidence-based scientific support to the European policymaking process. The scientific output expressed does not imply a policy position of the European Commission. Neither the European Commission nor any person acting on behalf of the Commission is responsible for the use that might be made of this publication. For information on the methodology and quality underlying the data used in this publication for which the source is neither Eurostat nor other Commission services, users should contact the referenced source. The designations employed and the presentation of material on the maps do not imply the expression of any opinion whatsoever on the part of the European Union concerning the legal status of any country, territory, city or area or of its authorities, or concerning the delimitation of its frontiers or boundaries.

#### **Contact information**

Name: Stefano NATIVI Address: E. Fermi 749, 21027 Ispra VA (Italy) Email: stefano.NATIVI@ec.europa.eu Tel.: +39 0332 785075

Name: Max CRAGLIA Address: E. Fermi 749, 21027 Ispra VA (Italy) Email: massimo.CRAGLIA@ec.europa.eu Tel.: +39 0332 786269

EU Science Hub https://ec.europa.eu/jrc

JRC122457

EUR 30438 EN

PDF IS

ISBN 978-92-76-25160-6

ISSN 1831-9424

4 doi:10.2760/430025

Luxembourg: Publications Office of the European Union, 2020

© European Union, 2020



The reuse policy of the European Commission is implemented by the Commission Decision 2011/833/EU of 12 December 2011 on the reuse of Commission documents (OJ L 330, 14.12.2011, p. 39). Except otherwise noted, the reuse of this document is authorised under the Creative Commons Attribution 4.0 International (CC BY 4.0) licence (<u>https://creativecommons.org/licenses/by/4.0/</u>). This means that reuse is allowed provided appropriate credit is given and any changes are indicated. For any use or reproduction of photos or other material that is not owned by the EU, permission must be sought directly from the copyright holders.

All content © European Union, 2020, except: Cover image ©greenbutterfly©AdobeStock; page 9 – figure 1, spyglass icon and microscope icon (Openclipart); page 10 – figure 3 (Icon0.com via Flickr).

How to cite this report: NATIVI Stefano, DELIPETREV Blagoj, and CRAGLIA Max, *Destination Earth: Survey on "Digital Twins" technologies and activities, in the Green Deal area,* EUR 30438 EN, Publications Office of the European Union, Luxembourg, 2020, ISBN 978-92-76-25160-6, doi:10.2760/430025, JRC122457

#### Table of Contents

Executive Summary	6
Introduction	8
Digital Twin definitions	8
The Digital Twins philosophy	8
Digital Twin components	9
Connection between the physical and the digital entities	9
Digital Twins interaction/composition	9
The Digital Twin ecosystem and reference framework	9
Digital Twins for Science Purposes	11
Digital Twins for Industry	11
Digital Twin Standardization Landscape	12
EUROPEAN UNION PROJECTS and ACTIVITIES	14
Horizon 2020 projects	14
↗ ExtremeEarth (H2020 Consortium; Food Security, Polar region)	14
↗ SPHERE (H2020 Consortium; BIM, Energy)	14
Consortium	14
↗ DIGITAL URBAN EUROPEAN TWINS: the DUET project (H2020 Consortium; Smart City)	15
Consortium	15
Foreseen pilots	16
CRESCENDO (Progressing on the next generation of European Earth System models)	16
↗ LEAD (Digital Twins for low emission last mile logistics)	16
Consortium	17
Projects in the Member States	17
Austria	18
↗ Sentinel-1 backscatter data cube	18
↗ Drought Watch	18
Belgium	18
↗ Digital Twin of the city of Antwerp: the DUET project (Belgium-The Netherlands; Sman 	
Finland	19
↗ A Digital Twin of the Finnish Forests - Forest Inventory Program in Finland (Forest)	19
Company	19
↗ ZeroGravity (Finland; SmartCity, Transportation)	19
Company	19
↗ Helsinki Digital Twin	20

France	20
⊅ DATA TERRA	20
	21
↗ AI4GEO Project	21
⊅ CO3D	22
↗ 3DExperienCity (Virtual Singapore and Virtual Rennes)	22
↗ Nosvillesvertes	23
abla Toward an operational hydrology with the SWOT downstream program	23
Germany	24
↗ ESM - Advanced Earth System Modelling Capacity project (2017-2020)	24
Digital Earth: Towards SMART Monitoring and Integrated Data Exploration of the Earth - Implementing the Data Science Paradigm	•
⊿Earth System Modeling	25
↗ Modular Observation Solutions for Earth Systems (MOSES)	25
↗ DWD Numerical Weather Prediction models	26
Greece	26
↗ LIFE-IP AdaptInGR	26
Italy	27
↗ ECOTWIN: Towards the definition of digital twins of specific ecosystems	27
↗ Knowledge Hub to analyze and simulate organic pollution	27
ス VLab (Virtual Laboratory orchestrator for Digital Twins)	28
Norway	28
↗ Kongsberg (Maritime simulation, Energy)	28
Company	29
Sweden	29
↗ A Digital Twin of The Finnish Forests - Forest Inventory Program in Finland (Forest)	29
The Netherlands	
↗ Marine data streams capacity	
SeaDataNet	
EMODnet	
Jerico-S3	
↗ PortForward: the Digital Twin of the port of Rotterdam (Smart infrastructures/City)	31
↗ Digital Twin of cities, the DUET project (Smart City)	31
Other relevant activities on Smart Cities	31
SOME RELEVANT INTERNATIONAL PROJECTS and ACTIVITIES	33
International Consortia	

CMIP Phase 6 (CMIP6): Overview CMIP6 Experimental Design and Organization (Climate modeling)
↗ OneGeology 4.0 (Geology)
↗ International Union of Geological Sciences (IUGS): Deep Time Digital Earth (DDE) initiative (Geology)
↗ Space Climate Observatory (SCO) International Initiatives
Australia
ハSW Digital Twin (Spatial data visualization, Digital Earth)
NSW foundation spatial data framework visualisation - NSW spatial digital twin
NSDI - QLD digital twin35
Digital Earth Australia35
Canada
↗ Maplesoft (Canada; System-level simulations and analysis)
Singapore
↗ 3DExperienCity (Virtual Singapore and Virtual Rennes)
USA
↗ Open Mobility Foundation (Safety, Smart City, Transportation)
Founding Members
↗ NSF EarthCube (Digital Earth)
↗ iModel.js (USA; Civil infrastructures, BIM)
↗ Descartes Labs: Digital Twin of planet Earth
Company
Relevant international activities on Smart Cities
Annex: Digital Twin definitions
Acknowledgements
References
Glossary

#### **Executive Summary**

Digital Twins have been around for decades, especially in industrial processes. However, with the recent advent of transformative digital technologies (i.e. IoT, AI, ML, Big Data analytics, and ubiquitous connectivity) Digital Twins are changing most of the society sectors, providing the most advance pattern to make the physical and the digital worlds interact.

Naturally, this is also true for the scientific sector, and in particular those disciplines that are engaged in understanding and addressing the Global Change effects. Thanks to the Digital Twins growing development, for the first time, it is possible to envision a digital replica of important natural and social phenomena and processes, trying to anticipate their behavior.

There exist diverse definitions of Digital Twins, reflecting the diverse concerns of the industrial, scientific, and standardization sectors (in particular IEEE and ISO/IEC), which have been working on their description and realization.

The main interaction features characterizing a Digital Twin are:

- Interoperability;
- Information Model;
- Data Exchange;
- Administration;
- Synchronization;
- Push mode (Publish Subscribe).

According the scientific research, there is still the need to address the following challenges to push Digital Twins implementation and effective use:

- Unify data and model standards;
- Share data and models;
- Innovate on services;
- Establish forums.

In industry, Digital Twins are well used in "vertical" sectors/application areas, including: manufacturing, energy, smart cities, farming, building, healthcare.

For the applied scientific and research areas, this preliminary study recognized the following areas:

Main research and development areas	Activities recognized	Source (European funded activity and/or country/Consortium that reported the activity)
Earth System Modeling/Digital Earth	CRESCENDO; DATA TERRA; GAIA DATA; Advanced Earth System Modelling Capacity project (ESM); Digital Earth: Towards SMART Monitoring and Integrated Data Exploration of the Earth System - Implementing the Data Science Paradigm; DWD	H2020 project; France; Germany; CMIP; OneGeology; IUGS; Australia; USA;
	Numerical Weather Prediction models; CMIP Phase 6;	

	One Carlany 4.0, Dans Time Disited Fauth (DDF) initiation	
	OneGeology 4.0; Deep Time Digital Earth (DDE) initiative;	
	NSW Digital Twin; EarthCube; Descartes Labs: Digital Twin	
	of planet Earth;	-
3D Imaging	AI4GEO; 3DExperienceCity; CO3D	France
Water monitoring	Sentinel-1 backscatter data cube; SWOT downstream	Austria; France
	program;	
Drought monitoring	Drought Watch	Austria
Forest monitoring	Forest Inventory Program in Finland	Finland; Sweden
Ecosystems monitoring	ECOTWIN; Nosvillesvertes	Italy, France
Maritime simulation	Kongsberg; Marine data streams capacity; SeaDataNet;	Norway; The
and monitoring	EMODnet; Jerico-S3	Netherlands
Polar region	ExtremeEarth	H2020 project
monitoring		
Extreme natural	Modular Observation Solutions for Earth Systems (MOSES);	Germany; H2020;
phenomena	ExtremeEarth	
monitoring		
Food Security	ExtremeEarth	H2020 project
monitoring		
Pollution monitoring	Knowledge Hub to analyze and simulate organic pollution	Italy
Smart cities/City Twins	DUET; The city of Antwerp; Helsinki Digital Twin;	H2020 project;
	3DExperienceCity; PortForward: the Digital Twin of the port	Belgium, The
	of Rotterdam; Open Mobility Foundation; Digital Built	Netherlands; Finland;
	Britain; Cambridge initiative; US smart cities (Boston,	France; Singapore;
	Pasadena, Portland,); Chinese Smart cities; Amaravati;	USA; UK; China; India.
	Nosvillesvertes.	
Smart	UrbanAI; PortForward: the Digital Twin of the port of	Finland; The
Transportation/Infrastr	Rotterdam; Open Mobility Foundation; Cambridge	Netherlands; USA; UK;
uctures	initiative;	
Smart buildings	SPHERE	H2020 project
Smart Energy	SPHERE; Kongsberg	H2020 project; Norway
Climate Change	LIFE-IP AdaptInGR;	Greece
adaptation strategies		
in urban areas		
Virtual Laboratories	VLab (Virtual Laboratory orchestrator for Digital Twins);	Italy; Canada; USA
	Maplesoft; iModel.js	

#### Introduction

The joint use of: AI, broadband and ubiquitous connectivity, (embedded) sensors, big data processing techniques, and cloud computing, has led to the creation of digital twins, artificial intelligent virtual replicas of physical systems (BARRICELLI, CASIRAGHI, & FOGLI, 2019).

"If the Internet of Thing is a disruptive technology that is applied to all industries and services and brings radical changes in human life, the Digital Twin will integrate and interwork the real world and the virtual world based on the Internet of Things. For this reason, the Digital Twin can be recognized as a dimension bridging technology in which a link is established between the real world and the virtual world" (ISO/IEC JTC 1, 2019).

#### Digital Twin definitions

Several definitions exist for the "Digital Twin" concept and systems, stemming from the diverse sectors and disciplines that have been using them. In the Annex, a set of significant definitions are reported. In the following, three definitions are outlined; they were respectively introduced by the ICT standardization, scientific research, and industrial sectors.

A digital twin is a virtual representation of a device or a group of devices that resides on a cloud or edge node. It can be used to represent real-world devices which may not be continuously online, or to run simulations of new applications and services, before they get deployed to the real devices [W3C]

A digital twin is a digital replica of a living or non-living physical entity. By bridging the physical and the virtual world, data is transmitted seamlessly allowing the virtual entity to exist simultaneously with the physical entity [El Saddik, A.]

A digital twin is a virtual representation of a physical object or system – but it is much more than a high-tech lookalike. Digital twins use data, machine learning, and the Internet of Things (IoT) to help companies optimize, innovate, and deliver new services [SAP]

#### The Digital Twins philosophy

As showed in Figure 1, the Digital Twins philosophy consists in decoupling a digital system from its physical entity(ies), making it easier to change one without changing the other. It also allows to utilize advanced data-driven modeling procedures in order to generate those insights that could not be carried out using the traditional observation models.

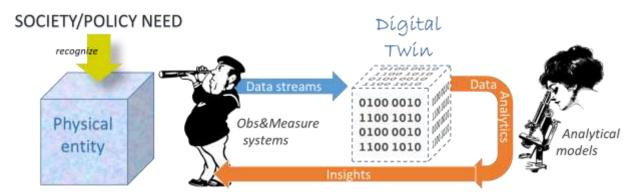


Figure 1. The Digital Twin approach

#### Digital Twin components

A Digital Twin considers three main components:

- Physical Entity;
- Digital Representation; and
- Connection between the physical and the digital entities.

#### Connection between the physical and the digital entities

The connections between the two entities is represented by the data that flows from the physical to the digital/virtual representation and the information/insight that is generated from the digital/virtual representation to the physical environment. The specific information/insight generated by the digital twins is driven by use cases. For example, a digital twin can be used for monitoring, diagnostics and prognostics to optimize processes and entities performances and utilizations. Sensory data can be combined with historical data, human expertise and simulation learning to improve the outcome of prognostics.

#### Digital Twins interaction/composition

The main interaction features are:

- Interoperability;
- Information Model;
- Data Exchange;
- Administration;
- Synchronization;
- Push mode (Publish Subscribe).

#### The Digital Twin ecosystem and reference framework

The Digital Twin ecosystem and reference framework, as defined by ISO JTC1, are depicted in Figure 2 and Figure 3.

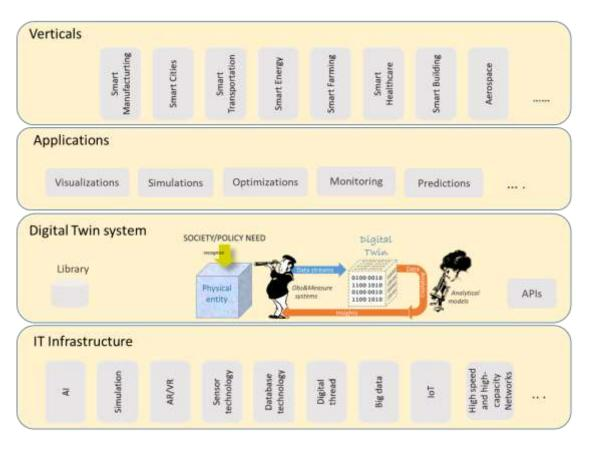


Figure 2. Digital Twin ecosystem (an elaboration of ISO JTC AG11 on Digital Twin)

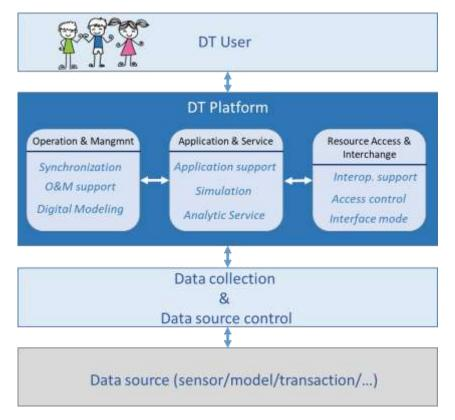


Figure 3. Digital Twin reference framework (an elaboration of the ISO 23247 Digital Twin manufacturing framework)

#### Digital Twins for Science Purposes

Digital Twins are changing how technologies such as IoT, AI, ML, and Big Data analytics are being thought about. These innovative technologies are utilized to create virtual representations of physical processes/entities and understand their behavior anticipating their possible reactions to simulated events. Digital Twin is based on a multi-disciplinary approach and team, playing an important role to advance the scientific state-of-art. Physical domain experts must work with engineers, computer scientists and process experts to develop an effective (e.g. self-learning) Digital Twin. The range of disciplines needed will widen as applications diversify.

This is particularly important to contribute to the European Green Deal strategy, where key objectives are, for example, the energy efficiency of built environment (i.e. the most important decarbonization strategy) and the adaptation of our Society and economy to the climate change –such as the resilience of urban centres, the adaptation of agriculture production, and the risk reduction to natural hazards.

Today, Digital Twin technology is commonly used as a key instrument towards the implementation of the Digital Earth concept –i.e. a comprehensive virtual representation of the planet (ISDE, 2020). Sveral projects and initiative have developed virtual/digital representations of natural or social entities, processes or phenomena.

Academia and Research are asked, in addition to improving modelling techniques, to further focus on data optimization and interoperability with modeling platforms. According to a manuscript (Fei & Qinglin, 2019) recently published by Nature on pushing Digital Twins, the scientific sector must work on four challenges:

- (a) Unify data and model standards;
- (b) Share data and models;
- (c) Innovate on services;
- (d) Establish forums.

#### Digital Twins for Industry

Digital Twins have been used for decades in industry. However, they have seen a new spring with the advent of Industry 4.0. According to the "Vertical" sectors/application areas, Digital Twins and their applications can be classified as reported by Table 1.

Table 1. Industries and applications of Digital Twins [source: ISO JTC1]

Industry Applications	
Manufacturing	<ul> <li>Design verification</li> <li>Predictive maintenance</li> <li>Process optimization</li> <li>Safety management</li> <li>Equipment utilization, etc.</li> </ul>
Energy	<ul> <li>Power monitoring and management</li> <li>Failure analysis</li> <li>Grid operation and maintenance, etc.</li> </ul>
Smart cities	<ul> <li>Transportation monitoring</li> <li>Urban planning</li> <li>Strategy evaluation</li> <li>HVAC (heating, ventilation and air conditioning) control, etc.</li> </ul>
Farming	<ul> <li>Planting optimization and monitoring,</li> <li>Machine and products tracking</li> <li>Pesticide monitoring, etc.</li> </ul>
Building	<ul> <li>Progress monitoring</li> <li>Budget control and adjustment</li> <li>Building quality assessment</li> <li>Worker safety monitoring</li> <li>Resource allocation and waste tracking, etc.</li> </ul>
Healthcare	<ul> <li>Health monitoring</li> <li>Personalized medicine</li> <li>Medical resource allocation, etc.</li> </ul>

#### Digital Twin Standardization Landscape

In 2019, ISO JTC1 (Information Technology) created an Advisory Group (i.e. AG11) to recognize the standardization landscape, the possible existing gaps, and eventually recommend the creation of Systems Integration entity in the form of a new Subcommittee on Digital Twins. This possible Subcommittee should cover the following subjects:

- Foundational standards;
- Functional requirements of a digital twin;
- Integration and collaboration among digital twins;
- Testing and evaluation;
- Use cases and applications.

They all seem to be of interest for Destination Earth.

AG11 distinguished between Support Technologies and Application Areas standardization activities, producing a list of relevant specifications –see Table 2.

Table 2. relevant standardization activities for Digital Twins

Tania	Delevent standardization activity			
Торіс	Relevant standardization activity			
	Support Technologies			
Simulation	IEEE 1516, SISO			
Identification and	ISO/IEC JTC 1/SC 31			
Sensing				
AR/VR	ISO/IEC JTC 1/AG 13, ISO/IEC JTC 1/SC 24, IEEE P2048, Khronos Group			
Product properties	IEC SC3D, ISO/TC 184/SC 4			
IoT	ISO/IEC JTC1 SC 41			
AI	ISO/IEC JTC1 SC 42			
IT Security	ISO/IEC JTC1 SC 27			
Cloud computing and	ISO/IEC JTC 1/SC 38			
distributed platforms				
Application/Vertical Areas				
Energy	IEC/TC 57			
Smart Cities	IEC SyC Smart Cities, ISO/IEC JTC1 WG11			
Farming	ISO/TC 23/SC 19, ITU-T			
Building	ISO/TC 59/SC 13			
Healthcare	ISO/TC 215			
Manufacturing and	ISO/TC 184, IEC/TC 65, JWG 21, IEC SyC SM, IEEE P2806			
Process industries				

# EUROPEAN UNION PROJECTS and ACTIVITIES

#### Horizon 2020 projects

#### ↗ ExtremeEarth (H2020 Consortium; Food Security, Polar region)

The objective of ExtremeEarth project is to extract valuable knowledge and commercial value from data, noticeably Copernicus.

ExtremeEarth addresses a couple of use cases that bring together the Food Security and Polar TEPs. Knowledge extraction is done through deep learning techniques that work at the extreme scale of data expected in Copernicus.

Funding: ExtremeEarth is an H2020 project (about 6 M euro) started on the 1<sup>st</sup> of January 2019.

#### ↗ SPHERE (H2020 Consortium; BIM, Energy)

SPHERE<sup>1</sup> is a 4-year Horizon 2020 project that aims to provide a BIM-based Digital Twin Platform to optimize the building lifecycle, reduce costs and improve energy efficiency in residential buildings.

Carried out by 19 SMEs, RTOs and Large Enterprises<sup>2</sup> across Europe, it aims to provide citizens, stakeholders as well as city administrations and urban developers with an integrated ICT platform that will allow a better assessment and development of the Design, Construction and Performance of residential buildings thanks to its two planes of innovation: a Building-centred Digital Twin Environment based on an Integrated Design and Delivery Solutions (IDDS) framework for seamless and efficient updating and synchronization:

SPHERE will help boost buildings' energy performance throughout their lifecycle and reduce time, costs & the environmental impact of construction and renovation processes

- 25% Less CO2 and GHG emissions in buildings.
- 25% Reduction in construction time.
- 15% Less energy demand during the operational phase.

#### Consortium

Composed of 20 partners from 10 different EU countries, consisting of SME technology leaders as well as software tool providers and expert researchers. The combination and integration of their knowledge and experience is the key to SPHERE's success.

• IDP Ingeniería y Arquitectura Iberia S.L.U. is an innovative and multidisciplinary SME with services ranging from civil & infrastructure engineering, environmental sciences, ICT to project

<sup>&</sup>lt;sup>1</sup> <u>https://sphere-project.eu</u>

<sup>&</sup>lt;sup>2</sup> <u>https://sphere-project.eu/consortium/</u>

management & consultancy. With six offices between Spain and Latin America, IDP currently consists of a team of approximately 250 professionals.

- VTT technical coordinator. BIM, ICT systems & UCD. Pilot support.
- Other project partners are: R2M solution, Comsa, Octopussy & co., Eurecat, Comet, TNO, BASF, Eanex, Ekodenge, Caverion, Cree, De5, Nuig, Vrm tech, Ascora, Empresarios agrupados

## ↗ DIGITAL URBAN EUROPEAN TWINS: the DUET project (H2020 Consortium; Smart City)

DUET<sup>3</sup> is a brand new innovation initiative which leverages the advanced capabilities of cloud and high-performance computing (HPC), in the form of Digital Twins, to help public sector decision-making become more democratic and effective. By creating digital replicas of a city, people, no matter their background, can use the Digital Twins 3D and 2D interfaces for easy policy impact exploration and experimentation across entire cities and regions.

**DUET's use of Digital Twins truly changes the policy game**, disrupting the field of Smart Cities and transitioning to a new age of Responsive Cities. With Responsive Cities, solutions are not designed around citizens, they are designed with the citizen placed firmly at the center of the action. Where Smart Cities are technology driven and produce large amounts of data from fixed or centrally controlled sensors, Responsive Cities recognise that citizens are also a major player in data generation which helps to shape real-time city decisions.

As a cooperative endeavour, involving 15 different partners from across Europe, DUET are always on the look out for new collaboration opportunities. If you are interested in Digital Twins, have an initiative to share, or want to connect for any reason at all just drop us a line using the contact form below.

#### Consortium

DUET are a European wide consortium who have come together to stimulate, learn from and collaborate with each other to create the EU's first digital twin's dedicated to urban policy making. Part funded by the European Union, the project has received a grant under the H2020 programme.



<sup>&</sup>lt;sup>3</sup> <u>https://www.digitalurbantwins.com</u>

#### Foreseen pilots

Three pilots are foreseen by DUET:

- Athens
- Pilsen
- Flanders

#### ↗ CRESCENDO (Progressing on the next generation of European Earth System models)

The main objectives of CRESCENDO<sup>4</sup> are: (a) improve the representation of key processes in European Earth System Models (ESMs); (b) Evaluate thoroughly the scientific performance of these models; (c) Use the models to generate a new set of Earth system projections for the coming century and coordinate a European contribution to CMIP6 ensuring new socio-economics scenarios; (d) Ensure knowledge developed in the project is communicated to key stakeholder communities in an engaging and understandable form.

The CRESCENDO project, led by the National Centre for Atmospheric Science (NCAS) and the University of Leeds facilitates a coordinated European contribution to the 6th Coupled Model Intercomparison Project (CMIP6) where the climate research community compares a range of International Earth System Models using common sets of experimental protocols, to improve our knowledge of the Earth's climate processes and provide the best possible future projections to governments and decision-makers. CRESCENDO in particular better informs a number of key Model Intercomparison Projects (MIPs) where biogeochemical and aerosol components are of critical importance to delivering realistic future projections. Such components include: the terrestrial and marine carbon cycle, vegetation processes, permafrost, atmospheric chemistry and aerosols.

CRESCENDO is structure in 5 Research Themes (RTs) plus a Project management work package. Each RT addresses a science or dissemination goal of the project. RTs are further divided into work packages (WPs) allowing increased research focus.

CRESCENDO brings together 7 European Earth System Modelling (ESM) teams and 3 European Integrated Assessment Modelling (IAM) groups, with experts in ESM performance evaluation, ESM future projection analysis, climate impacts, regional downscaling and science communication, representing 10 European countries.

#### ↗ LEAD (Digital Twins for low emission last mile logistics)

LEAD <sup>5</sup>will create Digital Twins of urban logistics networks in six cities (Budapest, Lyon, Madrid, Oslo, Porto The Hague), to support experimentation and decision making with on-demand logistics operations in a public-private urban setting. Value cases co-design. The project is based around the principles of:

Value cases co-design: The project will develop a contextual framework to support the design and implementation of cost-effective sustainable integrated city logistics systems, by involving stakeholders in the co-creation of innovative last mile solutions and services that address the needs of the on-demand economy.

<sup>&</sup>lt;sup>4</sup> <u>https://www.crescendoproject.eu/</u>

<sup>&</sup>lt;sup>5</sup> https://www.leadproject.eu/

Digital Twinning Tools: The project will design and develop a simulation-based impact assessment environment and a Digital Twin Model, for evaluating alternative city logistics strategies, measuring the impact of interventions and supporting well informed data-driven decision and policy making.

Validation in Living Labs: The project will demonstrate and validate project concepts and tools in six intervention areas (Madrid, The Hague, Lyon, Budapest, Oslo, Porto), with heterogeneous urban, social and governance conditions and logistics profiles, representative of the European diversity, involving all actors in exploring combinations of different measures toward implementing optimal logistics solutions.

Scale-up: The project will formulate a Roadmap towards PI-inspired zero emission city logistics consolidating project experiences from the Living Labs, accelerate take-up of sustainable solutions through stakeholder engagement and capacity building and provide practical guidelines on the use of LEAD tools and Digital Twins in SUMPs and SULPs process steps.



Consortium

Projects in the Member States

#### Austria

#### ↗ Sentinel-1 backscatter data cube

TU Wien and EODC are developing a global, high-resolution Sentinel-1 backscatter data cube to monitor soil moisture, water bodies, wetlands, frozen ground conditions, wet snow extent, and other dynamic land surface variables (Schubert, 2020). The resulting multi-variable data cube system can contribute to the all four areas addressed by the destination earth initiative –scientific contact: Wolfgang Wagner, TU Vienna.

#### ↗ Drought Watch

Funded by EU and ESA-funded, TU Vienna is contributing to the <u>https://droughtwatch.eu/</u> portal (Schubert, 2020). The portal exposes the thematic areas characterizing the Interreg DRIDANUBE (Drought Risk in the Danube Region). Based on data from the *AustrianDataCube*, the meteorological forecast data from *ZAMG*, and machine learning approaches, TU Vienna is working on an improved fire risk forecast system for the Alpine region (<u>https://climers.geo.tuwien.ac.at/climers/themes/wildfires/confirm/</u>). In addition, TU Vienna operates several other soil moisture and drought services, e.g. CCI, C3S, CGLS, HSAF, etc. (e.g. <u>https://dataviewer.geo.tuwien.ac.at/?state=e76559</u>) –scientific contact: Wouter Dorigo, TU Vienna.

#### Belgium

#### ↗ Digital Twin of the city of Antwerp: the DUET project (Belgium-The Netherlands; Smart City)

Imec, the world's leading research and innovation hub in the field of nanoelectronics and digital technology, and the Dutch innovation organisation TNO are launching a 'digital twin' of the city of Antwerp<sup>6</sup>. This digital 3D replica of the city combines noise pollution data with real-time sensor information from air quality and traffic, and computer models. It offers an up-to-date and predictive view of the situation in the city whereby the impact of planned measures can be simulated and tested.

Cities face major and complex challenges to reduce CO2 emissions, noise and traffic pollution in the city centre and to keep the city attractive, liveable and healthy. Interventions to improve a situation in a particular neighbourhood can have an impact on multiple factors and/or multiple locations in a city. For example, making a particular street car-free can have a positive impact on the air quality and noise pollution of adjacent neighbourhoods, but could also cause mobility and air quality in other places to deteriorate.

The digital twin presented this week by *Imec* and *TNO* is a highly realistic virtual representation of the city of Antwerp. It bridges the digital and physical worlds and supports policymakers and area developers in making complex decisions about urban quality of life. With the 'push of a button' the effects of certain scenarios on traffic, noise and air quality can be predicted in advance. The availability of more and up-to-date data from various sensors in the city makes future forecasts even more accurate and enables planners to make the best decisions for short-term measures. The digital twin was created on the basis of the simulation platform 'Urban Strategy' of the Dutch research institute

<sup>&</sup>lt;sup>6</sup> <u>https://www.imec-int.com/en/articles/imec-and-tno-launch-digital-twin-of-the-city-of-antwerp</u>

*TNO*, on which imec builds a new interactive interface and provides sensor data to enable the realtime linking and enrichment of the models. Partners in the project are *Dept. MOW* (Mobility and Public Works) of the Flemish Government, *TomTom* and *PTV Group*.

#### Finland

#### ↗ A Digital Twin of the Finnish Forests - Forest Inventory Program in Finland (Forest)

Finnish Forest Centre conducts an operational level forest inventory in Finland based on state of the art remote sensing technologies<sup>7</sup>. This program started in 2010 and lasts up to 2020.

At the moment there is a database that covers more than 12 million hectares of private forest land. By the year 2020 it will have high precision forest data from all the privately owned forests in Finland.

With a digital reproduction of real forest assets, you can optimise your supply chain, spot and prevent potential damage and manage your forest in virtual reality.<sup>8</sup>

The future of forestry is digital and virtual. Digital Forest Twin is a digital reproduction of a real-world forest area. It helps, for example, to calculate the value of a forest, steer forest planning, trade in wood, and plan and model functions related to wood, purchasing, harvesting and transportation.

#### Company

The project is managed by *Tieto EVRY* an international company (with headquarters in Finland and Sweden) that aims to create digital advantage for businesses and society.

#### ↗ ZeroGravity (Finland; SmartCity, Transportation)

ZeroGravity<sup>9</sup> core product is UrbanAI: a data fusion tool based on satellite imagery to model the city environment, be the city digital twin and enhance autonomous navigation in urban mobility applications.

#### Company

The company mission is to:

- Foster innovation in various industries by means of earth observation data
- Build a city digital twin that facilitates the transparency of the environmental, land usage, mobility state of urban areas in the past, present and future
- Get acquainted population with satellite imagery and unveil its lasting potential.

<sup>&</sup>lt;sup>7</sup> <u>https://www.arcgis.com/apps/MapJournal/index.html?appid=860d0103d1c74aa8bdb371ef3d5a57f9</u>

<sup>&</sup>lt;sup>8</sup> <u>https://www.tieto.com/en/who-we-serve/forest-pulp-and-paper/wood-and-fibre/wood-and-fibre-</u> <u>ecosystem-and-integration/digital-forest-twin/</u>

<sup>&</sup>lt;sup>9</sup> <u>https://www.zerogravity.fi</u>

#### ↗ Helsinki Digital Twin

Finland is building a Digital twin of its capital<sup>10</sup>. Helsinki 3D+ is an ICT development project that was started in 2015. It is now a full-time job for a team of three mavens. Helsinki 3D+ is not a traditional city survey or planning service. It is a tool that can collaborate across all multiple functions of the city for whenever the use of a city model could provide value.

#### France

#### ↗ DATA TERRA

In France a global project was initiated by building on the *DATA TERRA* databases and on knowledge gathered and produced by research teams about all the components of the Earth system and the users' needs (Benezeth, 2020) –the contact point is *DATA TERRA* Director Frédéric Huynh (IRD).

The DATA TERRA Research Infrastructure builds upon existing data hubs dedicated to specific Earth System compartments (AERIS for atmosphere, FORM@TER for solid Earth, ODATIS for ocean, and THEIA for land surfaces) and on cross-cutting services (Moreno, 2020): in particular, DINAMIS for accessing VHR and HR satellite images. Each data hub aims to ease access to satellite, aerial and insitu data acquired and managed by research laboratories or federative structures (OSUs, FRs, etc.), by national infrastructures like national observation departments (SNOs) and environmental research observation and experimentation systems (SOERE), and by the oceanographic fleet, aircraft, balloons and space missions.

In the context of the THEIA data hub, CNES is developing the **Hysope II** data hub, dedicated to hydrology. Hysope II includes a web based platform and associated services to access hydrological data coming from heterogeneous sources (multi-sensors satellites, in-situ data, numerical models products), provide visualization and on-demand analysis and virtual development environments, generate added-value products. Products provided by Hysope II at the global scale include water masks, water quality, snow cover, water height and discharge, soil moisture, etc.

One of the *DATA TERRA* objectives is to provide science-driven discovery and seamless access to multisource and multi-disciplinary data in and across the different Earth system compartments. It will facilitate and accelerate their use by scientific communities that may be far removed from those that produced them and for applications that may very differ from the context in which data have been acquired. This will be enabled by developing and implementing:

- User-oriented interfaces with data and knowledge portals (science gateways) built on a common language between all parties involved;
- Data services that will mask data geographic distribution and abstract the heterogeneity of storage facilities and models across the distributed data and service centres;
- Cloud-type distributed Digital Object Architecture (DOA) of data and computing services to support transparent data and computing resource sharing for processing, analysis and modelling wide area workflows across the DSCs and the associated data and computing infrastructures.

<sup>&</sup>lt;sup>10</sup> <u>https://www.virtualhelsinki.fi/</u>

#### 

A future project (starting beginning of 2021) is GAIA DATA. This project will allow to extend the concepts and the federation implemented by DATA TERRA to two other Research Infrastructures:

- CLIMERI-France is the national climate modelling infrastructure. It supports production of and access to results of reference climate simulations from two French models within the framework of international simulation projects for the World Climate Research Programme (WCRP). These climate simulations form the basis for IPCC reports and underpin the development of climate services.
- **PNDB**, the national biodiversity data hub, aims to federate existing data approaches within 'living Earth' research infrastructures and to encourage interactions between the Living Earth and Solid and Fluid Earth compartments, ensuring a high level of interoperability with information systems outside research infrastructures using biodiversity data, in particular the federating information systems of OFB, the French biodiversity office. PNDB is also working with the French node of the Global Biodiversity Information Facility (GBIF).

The GAIA DATA project is primarily aimed at scientific communities working to observe, understand and model the various domains of the Earth system, both in the geosphere and the biosphere, and their interactions. The project is being driven by the requirements of observation and modelling infrastructures and of enabling research at the interfaces of these domains, i.e., the solid Earth, oceans, atmosphere, land surfaces, biodiversity and climate, in order to meet the challenges facing research now and in the future.

Furthermore, GAIA DATA is underpinned by a European vision, through its involvement in the European and international observation systems contributing to the Copernicus programme, the European Open Science Cloud (EOSC), the European Strategy Forum on Research Infrastructures (ESFRI) and GEO. The consortium also includes the shared platform providing access to the multi-model results of international reference climate simulations (IPCC). GAIA DATA will enhance the consortium capacity to accommodate future reference simulations, open them to a wider range of climate research communities and enable cross-analysis of climate model data and observations.

GAIA DATA is supported by around thirty organizations and universities (CNRS, CNES, INRAE, Météo-France, IGN, MNHN, CEA, BRGM, IFREMER, IRD, Sorbonne University, Lille and Toulouse Universities, etc.) –the contact point is *DATA TERRA* Director Frédéric Huynh (IRD).

#### ↗ AI4GEO Project

Al4GEO project<sup>11</sup> aims at developing an automatic solution for producing 3D geospatial information and offer new value-added services leveraging innovative methods adapted to 3D imaging. The production of 3D geospatial information is a key stake for many sectors, and will benefit from the abundance of available data, such as CO3D data. Anyhow, skilled manual intervention is still needed to secure a certain level of quality, which is a barrier to mass production. In order to overcome this barrier, the **Al4GEO** initiative aims at developing an automatic solution for producing 3D geospatial information and offer new value-added services leveraging innovative methods adapted to 3D imaging. The four-year project revolves around:

<sup>&</sup>lt;sup>11</sup> <u>https://www.ai4geo.eu/index.php</u>

- Developing a set of technology building blocks to enable automatic production of qualified 3D maps and additional layers of information (3D objects and related semantics).
- Adapting these technology building blocks to different services such as 3D semantic urban mapping, macroeconomic indicators, decision support for water resources planning, autonomous transport systems, consumer search engines and IT platforms.

Funding: €30 million is to be invested over a period of 4 years. €13.5 million is funding from the French government "The Future for Investment Programme" (PIA) led by the Secretariat General for Investment and operated by the public investment bank, *BPI France*. AI4GEO is certified by the Aerospace Valley, Cap Digital and Finance Innovation competitiveness clusters. Thanks to this support, the project gets funding from the French investment funds (PIA).

Members of the AI4GEO consortium:

- CS Group, the project coordinator, is an expert in big data and cloud solutions and is in charge of developing the platform,
- CNES, the French space agency, IGN, the national mapping, survey and forestry agency and ONERA, the French aerospace research agency, contribute with their data, know-how and expertise in artificial intelligence and geospatial data processing to produce semantic 3D information. They ensure the link to the SMEs working on the project,
- The industry partners are Airbus Defence & Space, responsible for 3D urban mapping; CLS, for environment; CS group in charge of the R&D platform; GEOSAT for autonomous transport; QuantCube for business intelligence; and Qwant for the 3D search engine

#### ⊿ CO3D

Global high precision DEM is of considerable interest for a wide variety of applications. In the framework of a public (CNES) / private (Airbus) partnership, the CO3D constellation, including 4 satellites in the 0.5m class imagery, will be launched in 2023. The ground segment will allow 3D automatic production at global scale. The DEM altimetric accuracy is around 1 m. CO3D data will feed digital platforms aiming at producing value-added data in various thematic areas. These data will be of considerable value for many of the services provided by DATA TERRA.

#### ↗ 3DExperienCity (Virtual Singapore and Virtual Rennes)

Creation of a digital 3D representation of the cities of Singapore (Singapore) and Rennes (France)<sup>12</sup>. Thanks to the real-time input of several data related to demography, energy, mobility and transportations, vegetation, etc., the project aims to better understand how the city works, evaluate solutions, and understand how the city can be improved.

For Singapore, this initiative is managed by the National Research Foundation Singapore and Dassault Système (Virtual Singapore) (2015 – 2020). While for France (2017 – Ongoing) is managed by the *Rennes Métropole* and *Dassault Système* (Virtual Rennes).

Funding:

<sup>&</sup>lt;sup>12</sup> <u>https://ifwe.3ds.com/construction-cities-territories/3dexperiencityr</u>

- Singapore: Public funding (National Research Foundation). Total investment: SGD 70 million (ca. €45 million).
- Rennes: Public funding (Rennes Métropole, French government). Total investment €???

Stakeholders:

- Singapore : National Research Foundation Singapore, Singapore Land Authority, Singapore Government Technology Agency, Dassault Système.
- Rennes : Rennes Métropole, Images & Réseaux, local startups, Dassault Système.

#### ↗ Nosvillesvertes<sup>13</sup>

Creation of a digital representation of the green parts of all the French cities by combining aerial imagery and 3D (a cooperation between Kermap and the French national mapping IGN) and a demonstration on 20 world cities based on Pleiades imagery to come soon (a cooperation between Kermap, CNES the French space agency and Airbus).

#### $\nearrow$ Toward an operational hydrology with the SWOT downstream program

The future SWOT (Surface Water and Ocean topography), scheduled to be launch in February 2022, will provide the first global inventory and monitoring of terrestrial water bodies, an estimation of global storage change and give an estimate of river discharge. These unprecedented data open up new avenue for scientific research and leverage new services in hydrology. The SWOT downstream program has been set up to promote the SWOT data and ease the use of satellite-based data for the water cycle.

Basically, it first consists in developing operational products form Earth Observation like water surfaces mapping with Sentinel 1 and 2, water levels from altimetry, land cover map, soil moisture products (like drought index, surface water fraction), water quality indicators (turbidity, suspended matter, etc.). The global scale is targeted when possible with appropriate spatial and temporal resolutions.

All those data will be gathered into a platform named HYDROWEB-NG which is under development. Its main purpose is to give one single access to all water-related products coming from Earth Observation, modeling and in-situ and for all types of users from scientists to decision-makers.

Concurrently with these developments, pilot sites help users to evaluate the added-value of Earth Observation in water resources management and to integrate them into their own tools to develop new applications, indicators and services. For instance, more than 500 water elevation points derived from altimetry have been integrated in the hydrological information system of the CICOS, the Congo basin organism, to have a better hydrological state of the whole Congo basin. Those virtual stations complement to the few dozen working in-situ gauges. And over the Lake Chad, along with UNESCO, Earth Observation helps to monitor the water quality of the lake and its tributaries in the framework of the Biosphere Heritage of Lake Chad (BIOPALT) program.

<sup>13</sup> https://www.nosvillesvertes.fr

#### Germany

#### ↗ ESM - Advanced Earth System Modelling Capacity project (2017-2020)

This German project<sup>14</sup> aims to develop an Earth system modelling infrastructure leading to an Earth System Simulator. The objective is to use this modelling capacity to help solving challenges such as climate change, food availability, clean water, etc. The strategic objective of the project is also to develop an Earth System modelling strategy for the Helmholtz Association for the next 20 years (2020-2040) that takes into account cooperation with external stakeholders.

This project revolves around four Work Packages:

- WP1: Earth System Model Development. The main objective is to enhance the fidelity of Earth system models by improving the realism of key processes in Earth system model compartments and by establishing a common framework that facilitates the coupling of different Earth system components.

- WP2: Earth system data assimilation. This WP will allow to develop a data assimilation framework in order to improve models, provide best estimates of the current state of the Earth system, initialize predictions and design integrated Earth observing systems.

- WP3: Frontier simulations. Design, carry-out and analyze a set of cutting-edge simulations, using the latest Earth system modelling technology, to provide solutions to grand challenges.

- WP4: Strategic Development and Education.

Funding: the project is funded by the Helmholtz Association

Stakeholders:

- Alfred Wegener Institute, Helmholtz Centre for Polar and Marine Research (AWI)
- German Aerospace Centre (DLR)
- Jülich Research Centre (FZJ)
- GEOMAR, Helmholtz Centre for OCean Research Kiel
- *German Research centre for Geosciences*, Helmholtz Centre Potsdam (GFZ)
- Helmholtz Centre Geesthacht, Centre Materials and Coastal Research (HZG)
- Karlsruhe Institute of Technology (KIT)
- Helmholtz Centre for Environmental Research (UFZ)

## ↗ Digital Earth: Towards SMART Monitoring and Integrated Data Exploration of the Earth System - Implementing the Data Science Paradigm

The objective of the Digital Earth project<sup>15</sup> provides a holistic understanding of the Earth System in order to give answers to "Grand Challenge" questions (global change, sustainable use of resources, ecosystem dynamics and biodiversity, and causes and impacts of natural hazards). The project is organized into five Work Packages:

• WP1: SMART (Specific, Measurable, Accepted, Relevant and Trackable) Monitoring Designs. The aim is to develop frameworks for combining measurements from terrestrial, oceanic and atmospheric stations or short-term field campaigns.

<sup>&</sup>lt;sup>14</sup> Link: <u>https://www.esm-project.net/</u>

<sup>&</sup>lt;sup>15</sup> Link: <u>https://www.digitalearth-hgf.de/home</u>

- WP2: Data Exploration Framework. This WP will address challenges related to data provision and data analysis.
- WP3: Sustainable Collaboration. Governance structures to allow/facilitate exchange of services between centres.
- WP4: Success Evaluation.
- WP5: Project Management.

Funding: Total amount of €10 millions.

Stakeholders:

- Alfred Wegener Institute, Helmholtz Centre for Polar and Marine Research (AWI)
- Helmholtz Zentrum München, German Research Centre for Environmental Health
- Jülich Research Centre (FZJ)
- GEOMAR, Helmholtz Centre for OCean Research Kiel
- *German Research centre for Geosciences*, Helmholtz Centre Potsdam (GFZ)
- Helmholtz Centre Geesthacht, Centre Materials and Coastal Research (HZG)
- Karlsruhe Institute of Technology (KIT)
- Helmholtz Centre for Environmental Research (UFZ)

#### 

The Helmholtz "Earth System Modeling" project<sup>16</sup> started in 2017, the aim is to develop and apply innovative Earth system modelling capacity to contribute to solving grand challenges faced by mankind. Work will concentrate on enhancing the representation of Earth system model compartments, for which world-leading expertise is available within the consortium.

Another cornerstone of the project is the development of a flexible framework for the effective coupling of Earth system model components. Furthermore, advanced data assimilation capacity has been developed, which brings the ability to combine Earth system models with observations to the next level. The Earth system modelling infrastructure will be used in a set of coordinated simulations – referred to as frontier simulations – that push the boundaries of existing knowledge.

Funding: funded by the Helmholtz Association over a period of three years, the ESM project started on 1 April 2017. It will continue as a Cross-Cutting Activity in the new research program "Changing Earth – Sustaining our Future" (2021–2027).

<sup>↗</sup> Modular Observation Solutions for Earth Systems (MOSES)

MOSES<sup>17</sup> is a novel observing system of the Helmholtz Association, developed by the Helmholtz Centres in the research field "Earth and Environment". It comprises highly flexible and mobile observation modules which are specifically designed to investigate the interactions of short-term events and long-term trends across Earth compartments. Heat waves, hydrological extremes, ocean eddies and permafrost thaw will be in the focus of this new event-oriented observation and research initiative.

<sup>&</sup>lt;sup>16</sup> <u>https://www.esm-project.net</u>

<sup>&</sup>lt;sup>17</sup> <u>https://www.ufz.de/moses/index.php?en=44514</u>

#### ↗ DWD Numerical Weather Prediction models

Deutscher Wetterdienst (DWD) has a focus on the development of numerical weather prediction models, but also applies these model for the reconstruction of realistic atmospheric patterns for the last decades. Currently the focus of these 'reanalysis' activities is on high resolution products for Europe. Significant progress has been made within the last years and the datasets are now widely used in a broad range of applications (see for example in a recent review on these activities Kaspar et al. 2020<sup>18</sup>). Together with other partners, DWD is also working on the expansion of these model systems with additional components of the Earth System (e.g. the development of Terrestrial Systems Modeling Platform (TerrSysMP) (see Figura et al., 2019<sup>19</sup>).

The new generation of DWD's weather prediction models (ICON) allows a local refinement within global simulations and is developed together with the Max-Planck-Institute for Meteorology (Zängl et al., 2015<sup>20</sup>). Within that cooperation the focus of MPI is on an Earth System version of the model: ICON-ESM describes atmosphere, ocean and land by means of model components that are coupled by fluxes of energy, momentum, water, and carbon dioxide at the surface<sup>21</sup>. DWD has currently ongoing activities to develop a next generation regional reanalysis based on the ICON-NWP-model. Such datasets also form the basis for an analysis of extreme events, as for example carried out by the German ClimXtreme consortium<sup>22</sup>.

#### Greece

#### ↗ LIFE-IP AdaptInGR

The LIFE-IP AdaptInGR project<sup>23</sup> has the main objectives to boost the implementation of Climate Change Adaptation Strategy of Greece both at National and Regional scales and to monitor and evaluate pilot adaptation actions at Regional and Municipal level (Zerefos, 2020).

Within the project, the scientific evidence of climate change in Greece is revealed with the participation of scientific experts from the Academy of Athens and other institutions. More specifically, state-of-the-art and high spatial resolution regional climate model results are used to provide future climate projections and to assist the study of climate change impacts through the calculation climatic indices (e.g. for extreme weather events). These indices are related to the priority sectors of the Greek Climate Change Adaptation Strategy (e.g. biodiversity and natural ecosystems, agriculture and forestry etc.).

All the scientific data and outcomes of the project will be visualized and presented in an Adaptation Hub as an online knowledge and information sharing platform for climate adaptation. The Adaptation Hub will:

a) provide tools and resources for assisting decision-makers at different levels and sectors in the different steps of the adaptation policy cycle,

<sup>&</sup>lt;sup>18</sup> <u>https://doi.org/10.5194/asr-17-115-2020</u>

<sup>&</sup>lt;sup>19</sup> https://meetingorganizer.copernicus.org/EMS2019/EMS2019-508-1.pdf

<sup>&</sup>lt;sup>20</sup> https://doi.org/10.1002/qj.2378

<sup>&</sup>lt;sup>21</sup> <u>https://www.mpimet.mpg.de/en/science/models/icon-esm</u>

<sup>&</sup>lt;sup>22</sup> www.climxtreme.net

<sup>&</sup>lt;sup>23</sup> <u>https://www.adaptivegreece.gr/el-gr/home/artmid/732/articleid/23/greeks-consider-climate-change-as-the-second-biggest-challenge-according-to-a-survey-by-the-life-ip-adaptingr-project-</u>

- b) raise awareness among the different target groups on adaptation, including citizens, and
- c) promote the sharing of good practice among adaptation stakeholders.

#### Italy

#### ↗ ECOTWIN: Towards the definition of digital twins of specific ecosystems

The ECOTWIN project (Provenzale & Basset, 2020) builds upon the results of the ECOPOTENTIAL EU H2020 project, with its system of Virtual Laboratory Platforms, and the activities of the EU LifeWatch ERIC Common Facilities and their notion of Virtual Research Environments. ECOTWIN provides an integrated understanding and virtual description/modelling of ecosystems and of the related geosphere-biosphere interactions. The goal of the project is to build digital twins ("ecotwins") of specific ecosystems, to allow exploration of the potential effects of climate and land-use change, pollution, and introduction of alien species before such forcing factors impact the real ecosystems, also validating potential adaptation and risk mitigation strategies. The ECOTWIN project thus intends to provide answers to "Grand Challenge" questions in the realm of natural ecosystems, intended – as in the founding work of Tansley – as "...the whole system (in the sense of physics), ... forming what we call the environment". Parallel to the research activities, several dissemination actions are ongoing, including the set-up of an interactive "Virtual Museum" of ecosystems for schools and the general public.

Funding: the project is funded by the Italian Government, through national projects to *LifeWatch* (e.g., PON IR *LifeWatch Plus*), for a total of about 10 million Euro.

Partners:

- National Research Council (CNR)
- University of Salento
- University of Bologna
- National Institute of Nuclear Physics (INFN)

#### ↗ Knowledge Hub to analyze and simulate organic pollution

Organic pollutants are big environmental and human health concern. International treats aim to support Governments and all interested Parties in the evaluation of the effectiveness of measures undertaken to reduce the impact of organic contamination on human health, food, and ecosystems.

*CNR-IIA* developed a Knowledge Hub (KH): a user-oriented tool designed to support interested Parties to evaluate the effectiveness of different policy scenarios aiming to reduce the impact of organic contamination –starting from Mercury. The KH makes use of a platform denominated HERMES, which is the core of the downstream integrated tools that are part of the KH. The main policy relevant questions to be answered by using the KH are (Pirrone, 2020):

• What is the relative contribution of each anthropogenic emission source to the global atmospheric pollutant budget?

- What is the relative contribution of anthropogenic sources compared to emissions from natural processes?
- What Best Available Technologies are there to reduce pollutant emissions from anthropogenic sources?
- What are the feasible scenarios of anthropogenic emission reduction by source type?
- What would be the benefit of anthropogenic emission reduction in terms of reduction of pollutant bio-accumulated in biological endpoints such as fish and marine mammals?
- What would be the time lag between reductions in anthropogenic emissions reduction and reduction in pollutant bio-accumulated in fish and marine mammals?
- What would be the cost of emission reduction strategies by source category?
- What would be the effectiveness of measures implemented to reduce Hg emissions by source category?
- What is the relationship between atmospheric deposition of pollutant to marine waters and pollutant bio-accumulated in fish?
- Would a reduction in anthropogenic pollutant emissions to the atmosphere lead to a reduction of pollutant bio-accumulated in marine biota such as fish at different trophic levels?
- What would be the change in atmospheric pollutant deposition over land and oceans if a 50% reduction in emissions would be achieved in i.e., North America, Europe and Central Asia?
- What would be the response to a 50% reduction in atmospheric pollutant deposition to oceans today by pollutant bio-accumulated in marine biota during the following 10, 20, 30 years?

Point of contact: CNR-IIA –Rende and Rome departments

#### ↗ VLab (Virtual Laboratory orchestrator for Digital Twins)

The *National Research Council* (CNR) of Italy, in collaboration with the JRC, has developed an orchestration framework to generate Digital Twin services starting from distributed resources, accessed through scalable infrastructures –i.e. heterogeneous clouds environments.

The first version of the framework has been utilized in some H2020 projects dealing with SDGs and the generation of actionable knowledge from Earth observation data streams and process-driven analytical models.

Contact points: CNR-IIA – Florence department and JRC B6 unit

#### Norway

#### ↗ Kongsberg (Maritime simulation, Energy)

*Kongsberg*<sup>24</sup> is engaged in building an autonomous ship that will be operated from shore. An operator in the onshore control room needs to know what the ship is going to do when unplanned events occur, and that is where a digital twin comes in. Let's say two ships meets. Input tells the digital twin the

<sup>&</sup>lt;sup>24</sup> https://www.kongsberg.com/digital/resources/news-archive/2019/digital-twin---the-road-to-autonomy/

directions and speed of the ships. The digital twin analyzes the situation and can tell the operator what the ships will do in the next five minutes. Then the operator can rest assured that the systems in the ship make the right decision. In the future this technology can be scaled so that an operator can operate a fleet of autonomous ships. A digital twin will then become an integral part of the entire system.

*Kongsberg Digital* also provides digitalization solutions to wind farms to make renewable energy production more cost efficient. Renewable energy sources are growing in importance, but the inflexible and decentralized nature of renewable energy production, combined with increasing use, can put a new demand on power grids.

Moving from today's situation where power generation happens at a few locations to a situation where power will be consumed and produced (the so called prosumer) scattered across nations, the demand on existing grid infrastructure will be challenged. The supply and demand situation will be more unpredictable and coupled with advancement in batteries for storage and electric cars, we will need a more intelligent system to assist in operating the grid. This is the purpose of the digital twin. It can use real time data, historical data, physics-based models, machine learning models etc. to optimize operations of the grid. *Kongsberg Digital* even imagines twins in different nations connected and collaborating to the optimize power distribution on a continental scale. The project wants to be able to look at the total netload in connection with production and control the electricity grid efficiently. That requires flexibility for the times electric cars are being charged or Christmas dinner is cooked, but also batteries for storage of renewable energy. A digital twin will help organize and coordinate the power flow. In the future, a digital twin can analyse the wind conditions in Germany and suggest how the power producers in *Telemark* should optimize their production. According to *Kongsberg Digital*, "one day digital twins might optimize and coordinate power production in Europe via the power markets".

#### Company

*Kongsberg Digital* is a Norwegian provider of innovative software and digital solutions to customers within maritime, oil & gas and utilities. Together with the rest of *KONGSBERG*, *Kongsberg Digital* offers solutions within autonomy, smart data, augmented reality and other areas.

#### Sweden

↗ A Digital Twin of The Finnish Forests - Forest Inventory Program in Finland (Forest) See Finland

There is a Swedish bid related to the *ESA* call on precursors for the digital twin (area water management). Thus to be seen if they will be successful or not in the end (Nilsson, 2020).

*SMHI*, as well other institutes, are very interested in the topic and follow what *ECMWF* (and EUMETSAT) will do regarding Destination Earth (Nilsson, 2020).

#### The Netherlands

#### ↗ Marine data streams capacity

The Netherlands is active in many important activities and initiatives that are essential to enable the many possible marine Digital Twins (Schaap, 2020). Three are particularly significant:

#### SeaDataNet

*SeaDataNet*<sup>25</sup> is a distributed Marine Data Infrastructure for the management of large and diverse sets of data deriving from in situ of the seas and oceans.

Professional data centres, active in data collection, constitute a Pan-European network providing online integrated databases of standardized quality. The on-line access to in-situ data, meta-data and products is provided through a unique portal interconnecting the interoperable node platforms constituted by the SeaDataNet data centres.

The development and adoption of common communication standards and adapted technology ensure the platforms interoperability. The quality, compatibility and coherence of the data issuing from so many sources, is assured by the adoption of standardized methodologies for data checking, by dedicating part of the activities to training and preparation of synthesized regional and global statistical products from the most comprehensive in-situ data sets made available by the SeaDataNet partners.

#### EMODnet

The *European* Marine *Observation and Data Network* (EMODnet)<sup>26</sup> is a network of organisations supported by the EU's integrated maritime policy. These organisations work together to observe the sea, process the data according to international standards and make that information freely available as interoperable data layers and data products.

This "collect once and use many times" philosophy benefits all marine data users, including policy makers, scientists, private industry and the public. It has been estimated that such an integrated marine data policy will save at least one billion Euros per year, as well as opening up new opportunities for innovation and growth.

#### Jerico-S3

*JERICO-RI*: Joint European Research Infrastructure of Coastal Observatories<sup>27</sup> – a system of systems strengthening the European network of coastal observatories providing a powerful and structured European Research Infrastructure (RI) dedicated to observe and monitor the complex marine coastal seas and to:

- Provide services for the delivery of high quality environmental data,
- Access to solutions and facilities as services for researchers and users,
- Create product prototypes for EU marine core services and users,
- Support excellence in marine coastal research to better answer societal and policy needs.

JERICO-S3 will provide a state-of-the-art, fit-for-purpose and visionary observational RI, expertise and high- quality data on European coastal and shelf seas, supporting world-class research, high-impact

<sup>&</sup>lt;sup>25</sup> https://www.seadatanet.org/

<sup>&</sup>lt;sup>26</sup> https://www.emodnet.eu/en

<sup>27</sup> https://www.jerico-ri.eu/

innovation and a window of European excellence worldwide. It will significantly enhance the current value and relevance of the *JERICO-RI*, through the implementation of the science and innovation strategy elaborated as part of the *JERICO-NEXT* project.

Funding: the project is an H2020 project (about 10 Meur) started on the 1st February 2020.

#### ↗ PortForward: the Digital Twin of the port of Rotterdam (Smart infrastructures/City)

*PortForward*<sup>28</sup> includes software tools that enables port authorities to manage their port operations more efficiently and safely and reduce costs on the assets. They encourage collaboration and coordination between all port users, allowing for faster handling of ships, trains and inland vessels. This leads to a strengthening of the port's competitive position.

*PortForward* additionally offers digital solutions for shippers, freight forwarders and traders who want to increase their insight and control of their logistic chains. Consider for example a smart route planner that displays all the transport options from the coast through to the hinterland.

The automotive sector has set the precedent with the trend for connected cars; now, cargo ship manufacturers are following suit by connecting their vessels. In line with this trend, the Port of Rotterdam is teaming up with *IBM* to automate its ship clearance operations across its approximately 42-kilometer-long site. To this end, all relevant operations are to be digitalized by 2025. Various sensors that will continuously record data relating to water and weather, wind, temperature, visibility, ship movements, and free berths are currently being installed at the port.

↗ Digital Twin of cities, the DUET project (Smart City) See Belgium

#### Other relevant activities on Smart Cities

Digital twin for smart cities is relatively wide shared concept and research and innovation area<sup>29</sup>

The following table includes a list of other relevant activities in this vertical domain in the EU (sources: DG CNECT H.5 and ELISE project study on Digital Twins, and "Digital Twin Cities Analysis Report, 2020: Solution Providers' and City-Centric Perspective" report<sup>30</sup>):

Cities	Topics	Related Links(s)
Helsinki (Finland)	the Digital Twin as a testing tool open to the public	https://kartta.hel.fi/3d/mesh/Kalasatama/
, ,		https://kartta.hel.fi/3d/solar/#/
		https://kartta.hel.fi/3d/#/
		https://www.hel.fi/helsinki/en/administration/information
		/general/3d/view/
Rennes (France)	a digital project built around specific use case	http://3d.rennes2030.fr/Rennes2030/
	studies	

<sup>&</sup>lt;sup>28</sup> <u>https://www.portofrotterdam.com/en/port-forward/products</u>

<sup>&</sup>lt;sup>29</sup> Farsi, M., Daneshkhah, A., Hosseinian-Far, A., Jahankhani, H. (Eds.), 2020, Digital Twin Technologies and Smart Cities. Spriger editor. ISBN 978-3-030-18732-3.

<sup>&</sup>lt;sup>30</sup> <u>https://www.researchandmarkets.com/r/z6dkx8</u>

Amsterdam (The Netherland)		https://ec.europa.eu/jrc/communities/en/community/digit ranscope/useful-link/digital-twin-amsterdam
Angers (France)	3d model of the city to optimize service delivery	https://www.angers.villactu.fr/territoire-intelligent-la- modelisation-3d-dangers-et-de-son-agglomeration-est- lancee/
Herrenberg (Germany)	Digital twin for sustainability	https://phys.org/news/2020-05-digital-twins-sustainable- cities.html
Rotterdam (The Netherland)	a Digital Twin for managing the city's infrastructure assets	https://www.portofrotterdam.com/de/nachrichten-und- pressemitteilungen/hafen-rotterdam-arbeitet-mit-ibm- internet-of-things-an

## SOME RELEVANT INTERNATIONAL PROJECTS and ACTIVITIES

#### International Consortia

## ↗ CMIP Phase 6 (CMIP6): Overview CMIP6 Experimental Design and Organization (Climate modeling)

The overview paper on the CMIP6 experimental design and organization has now been published in GMD (Eyring et al., 2016)<sup>31</sup>. This CMIP6 overview paper presents the background and rationale for the new structure of CMIP, provides a detailed description of the CMIP Diagnostic, Evaluation and Characterization of Klima (DECK) experiments and CMIP6 historical simulations, and includes a brief introduction to the 23 CMIP6-Endorsed MIPs.

A brief summary can be found in the following overview presentation (CMIP6FinalDesign\_GMD\_180329.pdf) and below. After a long and wide community consultation, a new and more federated structure has been put in place. It consists of three major elements:

- a handful of common experiments, the DECK (Diagnostic, Evaluation and Characterization of Klima) and CMIP historical simulations (1850 near-present) that will maintain continuity and help document basic characteristics of models across different phases of CMIP,
- common standards, coordination, infrastructure and documentation that will facilitate the distribution of model outputs and the characterization of the model ensemble, and
- an ensemble of CMIP-Endorsed Model Intercomparison Projects (MIPs) that will be specific to a particular phase of CMIP (now CMIP6) and that will build on the DECK and CMIP historical simulations to address a large range of specific questions and fill the scientific gaps of the previous CMIP phases.

#### ↗ OneGeology 4.0 (Geology)

*OneGeology* is an international initiative of the geological surveys of the world who are working together with international and regional organisations and industry sponsors to improve accessibility and usefulness of global geoscience data needed to address many societal issues including mitigation of hazards, meeting resource requirements, and climate change.

Over the next 10 years, *OneGeology* will migrate its focus to the application, technology and opportunities arising from developing a multiscale suite of digital twin earth system models. These models will be an ensemble of 4D geospatial data (including sensor networks, parameters and properties), models and visualisations. One of the key elements will be the cyber-physical interaction, whereby sensor perturbation monitored in the real world will ultimately be reflected within the virtual twin model in near-real time.

<sup>&</sup>lt;sup>31</sup> <u>https://www.wcrp-climate.org/wgcm-cmip/wgcm-cmip6</u>

OneGeology is a consortium of member organisations with similar goals. Members are currently at different levels of expertise and engagement in digital twin technologies. Pilot initiatives: As a first step, the OneGeology Strategic Steering Committee identified several initial digital twin pilots (March 2019, Uppsala) to be worked on between interested members, to be presented at the International Geological Congress in Delhi in March 2020<sup>32</sup>:

- Crustal-scale minerals systems jointly led by the Geological Survey of Canada and Geosciences Australia urban subsurface interactions - led by TNO-Geological Survey of the Netherlands
- 2. Catchment scale jointly led by Geological Survey of Brazil and TNO-Geological Survey of the Netherlands
- 3. High-resolution energy corridors led by the British Geological Survey Coastal hazard led by the Geological Survey of Japan
- 4. Active volcano: Paektu Mountain, Korea led by the Geological Survey of South Korea
- Permafrost led by the Geological survey of Canada (discussed but unlikely to be ready for 2019)

## ↗ International Union of Geological Sciences (IUGS): Deep Time Digital Earth (DDE) initiative (Geology)

The DDE initiative<sup>33</sup> aims to link geological databases and make them accessible seamlessly from one portal - like a geoscience search engine or 'geological Google'.

DDE's primary aim is to focus on so-called 'long-tail' data—the difficult-to-get-at data that sit in institutes, libraries and on the computers of individual scientists. Informatics specialists contrast such data with the smaller number of large, more accessible data sets associated with sensors. DDE will link georeferenced databases and models together so that they can be used more efficiently, for example in the study of porphyry copper mineral deposits.

This network of earth science databases would be a one-stop link allowing earth scientists to access all the data they need to tackle big questions, such as patterns of biodiversity over geologic time, the distribution of metal deposits, and the workings of Africa's complex groundwater networks.

Funding: The DDE vision has stimulated large amounts of funding, including \$75 million from the Government of China to build a DDE-dedicated centre of excellence at Suzhou near Shanghai, with access to one of the world's fastest supercomputers, the Shenwei TaihuLight.

In the United States, plans are developing for a DDE centre of excellence looking at geological resources.

In Europe, it is hoped that the DDE can be linked with the 'OneGeology' concept.

#### ↗ Space Climate Observatory (SCO) International Initiatives

As an informal group of space agencies and international organizations, the Space Climate Observatory (SCO) International Initiative addresses the need to step up international coordination for accurate assessment and monitoring of the consequences of climate change from observations

<sup>&</sup>lt;sup>32</sup> <u>http://www.onegeology.org/docs/newsEvents/digital-Twin-leaflet.pdf</u>

<sup>&</sup>lt;sup>33</sup> <u>https://www.sciencemag.org/news/2019/02/earth-scientists-plan-meld-massive-databases-geological-google</u>

and numerical models. By conceiving methodologies that combine various data sources to provide scenarios for action, the SCO aims to become an important tool for decision-making on preparedness, adaptation and resilience to the impacts ofclimate change at the local level.

SCO projects make the best possible use of available satellite, environmental and socio-economic data to develop solutions to meet regional needs. They use existing data infrastructure such as DATA TERRA, DIAS, etc. as well as operational services (e.g. Copernicus). One key feature of SCO projects is to enable the adaptation of tools across several region and to larger scales. As an example, a flood recovery observatory (FLAUDE SCO project), combining regular satellite imagery and in-situ data, has been initiated by DDTM Aude and CNES thanks to a 2 years' collaboration agreement. This observatory allows to monitor the recovery process, with priority being given to the detection of log-jams on rivers and damaged vineyards. It consequently helps identifying agricultural, suburban and urban areas, where a change in land use can be initiated to reduce their vulnerability to future extreme rainfall events.

Australia

#### ↗ NSW Digital Twin (Spatial data visualization, Digital Earth)

*TerriaJS*<sup>34</sup> started as a web based platform prototype to test how to easily visualise the spatial data. Its core approach is data federation and slick user interface, all in a web browser. The platform grew from a handful of datasets from the then Department of Communications, to over 11,000 datasets today from over 50 organisations, ranging from Australian Commonwealth agencies, State and Local governments, cities and universities.

#### NSW foundation spatial data framework visualisation - NSW spatial digital twin<sup>35</sup>

The platform is under development for the NSW Department of Customer Service (DCS), Spatial Services. The project aims to respond to the NSW State Infrastructure Strategy by developing a web platform which allows visualisation and interrogation of 3D and 4D data models such as: buildings, strata, underground water and sewage pipelines, trees, reality meshes, BIMs etc. It combines the 3D elements with real time data, such as transport, air quality, fuel check, water gauges and others. Access to the platform is granted by the product owner, NSW Spatial Services.

#### NSDI - QLD digital twin

Similar to NSW Digital Twin, the NSDI - QLD Digital Twin is currently under development and will be released as a Proof of Concept in 2020. The platform aims to assist with assets identification and structural information for the planning and development of the South East Queensland (SEQ) City Deal.

#### Digital Earth Australia<sup>36</sup>

Digital Earth Australia (DEA) Maps is a website for map-based access to DEA's products. developed by Data61 CSIRO for Geoscience Australia.

<sup>&</sup>lt;sup>34</sup> <u>https://terria.io/applications</u>

<sup>&</sup>lt;sup>35</sup> <u>https://nsw.digitaltwin.terria.io</u>

<sup>&</sup>lt;sup>36</sup> <u>http://de-australia.terria.io</u>

DEA uses satellite data to detect physical changes across Australia in unprecedented detail. It identifies soil and coastal erosion, crop growth, water quality and changes to cities and regions. DEA Maps aim to provide easy access to DEA's products to help users to make more informed decisions.

#### Canada

#### ↗ Maplesoft (Canada; System-level simulations and analysis)

*Maplesoft Engineering Solutions* company<sup>37</sup> aims at reducing risk and lowering costs by developing a digital twin to use in system-level simulations and analysis.

 Engineering Solutions for Virtual Prototyping Maplesoft Engineering Solutions is positioned to offer cutting-edge software tools and expertise to support a virtual prototyping or "digital twin" design process that will help you meet the challenges of your engineering design projects. With experts in a variety of engineering fields, extensive experience in model-based design, and the superior system-level modeling and analysis tools MapleSim and Maple, Maplesoft can help you reduce development risk and bring high-quality products to market faster.

#### Maplesoft Engineering Solutions support:

- Virtual prototyping of the complete system in a single environment
- Early detection of problems related to subsystem interactions
- Parameter optimization and design analysis at the system level
- Optimized model code for in-the-loop simulations

#### Singapore

↗ 3DExperienCity (Virtual Singapore and Virtual Rennes) See France

#### USA

#### ↗ Open Mobility Foundation (Safety, Smart City, Transportation)

The *Open Mobility Foundation*<sup>38</sup> (OMF) is an open-source software foundation that governs a platform called the "Mobility Data Specification" (MDS). MDS is comprised of a set of Application Programming Interfaces (APIs) and code projects that enable standard communications between cities and users of the public right-of-way (i.e. e-scooter companies or city-run bus services) to improve safety and

<sup>&</sup>lt;sup>37</sup> <u>https://www.maplesoft.com/ns/manufacturing/digital-twin.aspx</u>

<sup>&</sup>lt;sup>38</sup> <u>https://www.openmobilityfoundation.org</u>

protect residents. Now used by over 50 cities, MDS was originally developed by the Los Angeles Department of Transportation.

#### Founding Members

Growing from work pioneered at the Los Angeles Department of Transportation, the founding municipal members of the coalition are Austin, Chicago, Los Angeles, Louisville, Miami Dade, Minneapolis, New York City DOT, New York City Taxi and Limo Commission, Philadelphia, Portland, San Francisco, San Jose, Santa Monica, Seattle, and Washington DC. Non-founding Municipal members will be solicited throughout the life of the Foundation. Additional board members will be added periodically as the number of municipal memberships increase.

Much of the work of the **Foundation will be based on the "digital twin" model**<sup>39</sup> described in the appended white paper, which specifies that municipalities own and control a definitive digital data model of urban mobility. This model represents the real-time and historic state of vehicles and other devices operating within the right-of-way managed by the city.

All technical Foundation work will support a service mesh of interoperable microservices using standardized APIs and data models, which can be hosted locally or in the cloud, and is designed to be cloud vendor-agnostic. All Foundation work will support federated identity services, role-based access control (RBAC), authentication and authorization based on open standards.

#### ↗ NSF EarthCube (Digital Earth)

EarthCube<sup>40</sup> was initiated by the National Science Foundation (NSF) in 2011 to transform geoscience research by developing cyberinfrastructure to improve access, sharing, visualization, and analysis of all forms of geosciences data and related resources. As a community-governed effort, EarthCube's goal is to enable geoscientists to tackle the challenges of understanding and predicting a complex and evolving solid Earth, hydrosphere, atmosphere, and space environment systems. The NSF's Directorate for Geosciences (GEO) and the Division of Advanced Cyberinfrastructure (ACI) partnered to sponsor EarthCube, which NSF anticipates supporting through 2022.

Since the beginning, the key principles guiding community-driven development of EarthCube cyberinfrastructure have been:

- standards for interoperability;
- leveraging and exploiting advanced technologies to better integrate, visualize, and analyze data;
- democratizing and improving access to data.

EarthCube has attracted an evolving, dynamic virtual community of more than 2,500 contributors, including earth, ocean, polar, planetary, atmospheric, geo-space, computer and social scientists, educators, and data and information professionals. We actively seek to engage individual researchers, students, and partners from across the geosciences and cyberinfrastructure sectors. EarthCube community members work together to:

• influence how data will be collected accessed, analyzed, visualized, shared and archived;

<sup>&</sup>lt;sup>39</sup> <u>https://members.openmobilityfoundation.org/wp-content/uploads/2019/06/OMF-White-</u> <u>Paper.pdf?utm\_campaign=citylab-</u>

maplab&utm\_medium=email&silverid=%25%25RECIPIENT\_ID%25%25&utm\_source=newsletter\_

<sup>&</sup>lt;sup>40</sup> <u>https://www.earthcube.org/</u>

- participate in interdisciplinary and collaborative research;
- contribute to the transformation of geoscience research through the emerging practices of digital scholarship, data and software stewardship, and open science.

Collectively, these activities are aimed to foster a better understanding of our complex and changing planet and enable the geosciences community to understand and predict responses of the Earth as a system, from the space-atmosphere boundary to the inner core of our planet.

#### ↗ iModel.js (USA; Civil infrastructures, BIM)

The iModel<sup>41</sup> open source solution is powered by Bentley Systems<sup>42</sup>. The company defines "Digital Twin" as a digital "replica" of a real physical thing and (optionally) related processes, including the functionality of systems and the roles of people and organizations. The Digital Twin may also include analysis and simulation models of the infrastructure and processes.

#### The Open Platform for Infrastructure Digital Twins

iModel.js is a platform for creating, accessing, leveraging and integrating infrastructure digital twins. An Infrastructure digital twin is a digital representation of an asset or system and the context and controls of its surrounding environment. Infrastructure owners and operators are embracing digital twins for better planning, delivery, operation and maintenance of their assets.

The heart of an Infrastructure Digital Twin is a relational database — known as an iModel — that contains components assembled from many sources. Changes to an iModel are managed by iModelHub and synchronized with distributed copies — creating a distributed database. The iModel.js platform can be used to integrate your infrastructure digital twin into your digital workflows, and contains tools for creating, visualizing, querying, mining, synchronizing, aligning, and securing your digital twin.

#### ↗ Descartes Labs: Digital Twin of planet Earth

Descartes Labs company is building a digital twin of planet Earth<sup>43</sup> using a pipeline of data from a diverse collection of satellites, at scale, to provide instant access to analysis-ready images of the entire world via a searchable, on-demand interface. It will be continuously updated with massive volumes of new information from historical and current satellite data, sensors, and data from their customers, to generate actionable intelligence.

Funding: The company has to-date raised almost \$60 million, the latest \$20 million through completion of Series B-2 bridge financing round.

#### Company

New Mexico-based Descartes Labs, is a startup founded in 2014 aiming to solves the geospatial industry's big data problem. Classing itself as a 'data refinery', the platform provides quick access to the complete catalogue of satellite imagery from Landsat, Sentinel, and Airbus OneAtlas, among other sources. Using machine learning and AI technologies, the company builds algorithms that unravel hidden patterns from the datasets. Into 2020, the company plans to grow further and apply its

<sup>&</sup>lt;sup>41</sup> <u>https://www.imodeljs.org</u>

<sup>&</sup>lt;sup>42</sup> <u>https://www.bentley.com/en</u>

<sup>&</sup>lt;sup>43</sup> <u>https://techcrunch.com/2019/10/11/descartes-labs-snaps-up-20m-more-for-its-ai-based-geospatial-imagery-analytics-platform/</u>

technology to more use cases. Looking ahead, the company is building what it describes as a "digital twin" of the earth, the idea being that in doing so it can better model the imagery that it ingests and link up data from different regions more seamlessly.

#### Relevant international activities on Smart Cities

The following table includes a list of relevant activities in the Smart City vertical domain for outside EU (sources: ELISE project study on Digital Twins, and "Digital Twin Cities Analysis Report, 2020: Solution Providers' and City-Centric Perspective" report<sup>44</sup>):

Cities	Topics	Related Links(s)
Zurich (Switzerland)		https://cesium.com/blog/2019/02/28/zurich-3d
		https://link.springer.com/article/10.1007/s41064-020-00092-2
Singapore	the most advanced Digital Twin to	https://www.nrf.gov.sg/programmes/virtual-singapore/video-gallery
	date	https://www.youtube.com/watch?time_continue=29&v=y8cXBSI6o44&
		feature=emb_title/
Digital Twin Cadaster		https://www2.delwp.vic.gov.au/data/assets/pdf_file/0023/446450/2
– Victoria (Australia)		0191210-Victorian-Spatial-Showcase-Craig-Sandy-The-roadmap-to-the-
		<u>3D-digital-cadastre-v1.0.pdf</u>
		https://www.propertyandlandtitles.vic.gov.au/media-
		releases/fishermans-bend-goes-4d-in-a-victorian-first
Digital Underground		https://digitalunderground.sg/
(Singapore)		
Digital Built Britain		https://www.cdbb.cam.ac.uk/
(United Kingdom)		
Cambridge	a Digital Twin applied to traffic	
	management	
Newcastle	a Digital Twin to help the city plan for	
	disasters	
Boston	a Digital Twin for supervising urban	
	planning projects	
Pasadena	a useful supervisory tool for the city's	
	public sector players	
Portland	a Digital Twin activated by residents'	
	cellular data	
Dubai	a Digital Twin project focused on the	
	user experience	
Jaipur	a Digital Twin to underpin urban	
	planning and supervision	
Yingtan	the 5G Digital Twin	
Amaravati	a city created from a Digital Twin	
Waterfront Toronto	smart city project managed by its	
	Digital Twin	

<sup>&</sup>lt;sup>44</sup> <u>https://www.researchandmarkets.com/r/z6dkx8</u>

#### Annex: Digital Twin definitions

Table 1. Digital Twins existing definitions

Definition	Authors
SDO	
A digital twin is a virtual representation of a device or a group of devices that resides on a cloud or edge node. It can be used to represent real-world devices which may not be continuously online, or to run simulations of new applications and services, before they get deployed to the real devices.	W3C (2020)
A digital asset on which services can be performed that provide value to an organization	ISO (2019)
Industry	
Digital twins are software representations of assets and processes that are used to understand, predict, and optimize performance in order to achieve improved business outcomes. Digital twins consist of three components: a data model, a set of analytics or algorithms, and knowledge.	Digital Twin by GE <sup>45</sup>
A digital twin is a virtual representation of a physical object or system – but it is much more than a high-tech lookalike. Digital twins use data, machine learning, and the Internet of Things (IoT) to help companies optimize, innovate, and deliver new services.	Digital Twin by SAP <sup>46</sup>
A digital twin is a virtual representation of a physical object or system across its lifecycle, using real-time data to enable understanding, learning and reasoning.	Digital Twin by IBM-1 <sup>47</sup>
A digital twin is a virtual representation of a physical entity or system. The digital twin is much more than a picture, blueprint or schematic: It is a dynamic, simulated view of a physical product that is continuously updated throughout the design, build and operation lifecycle. The digital twin and its corresponding physical object exist in parallel, evolving together as the physical product progresses and matures.	Digital Twin by IBM-2 <sup>48</sup>
The digital twin has long since established itself in industry, where it's revolutionizing processes along the entire value chain. As a virtual representation of a product, production process, or performance, it enables the individual process stages to be seamlessly linked. This creates a consistent improvement in efficiency, minimizes failure rates, shortens development cycles, and opens up new business opportunities: in other words, it creates a lasting competitive edge.	Digital Twin by SIEMENS <sup>49</sup>
A digital twin is a real time digital replica of a physical device	Digital Twin by NATIONAL INSTRUMENTS <sup>50</sup>
Scientific Literature	
In the context of Industry 4.0, a digital twin can be defined, fundamentally, as an evolving digital profile of the historical and current behavior of a physical	Aaron Parrott and Lane

<sup>&</sup>lt;sup>45</sup> <u>https://www.ge.com/digital/applications/digital-twin</u>

 <sup>&</sup>lt;sup>46</sup> <u>https://www.sap.com/italy/products/digital-supply-chain/digital-twin.html</u>
 <sup>47</sup> <u>https://www.ibm.com/internet-of-things/trending/digital-twin</u>

<sup>&</sup>lt;sup>48</sup> https://www.ibm.com/downloads/cas/KX8A3MWX

<sup>&</sup>lt;sup>49</sup> https://new.siemens.com/global/en/company/stories/industry/the-digital-twin.html

<sup>&</sup>lt;sup>50</sup> https://www.slideshare.net/gbacchiega/embedded-digital-twin-76567196

Warshaw (Deloitte Insight, 2017) <sup>51</sup>
Grieves & Vickers (2016) <sup>52</sup>
Glaessgen & Stargel, (2012) <sup>53</sup>
Tao, Sui, Liu, Qi, Zhang, Song, Guo, Lu & Nee, (2018) <sup>54</sup>
Bolton, McColl- Kennedy, Cheung, Gallen, Orsingher, Witell & Zaki, (2018) <sup>55</sup>
Söderberg, R., Wärmefjord, K., Carlson, J. S., & Lindkvist, L. (2017) <sup>56</sup>
El Saddik, A. (2018) <sup>57</sup>
The Gemini Principles (2018) <sup>58</sup>

<sup>&</sup>lt;sup>51</sup> <u>https://www2.deloitte.com/us/en/insights/focus/industry-4-0/digital-twin-technology-smart-factory.html</u>

<sup>&</sup>lt;sup>52</sup> Grieves, M. and J. Vickers, Digital Twin: Mitigating Unpredictable, Undesirable Emergent Behavior in Complex Systems, in Trans-Disciplinary Perspectives on System Complexity, F.-J. Kahlen, S. Flumerfelt, and A. Alves, Editors. 2016, Springer: Switzerland. p. 85-114

<sup>&</sup>lt;sup>53</sup> <u>https://ntrs.nasa.gov/archive/nasa/casi.ntrs.nasa.gov/20120008178.pdf</u>

<sup>&</sup>lt;sup>54</sup> <u>https://www.researchgate.net/publication/323397001\_Digital\_twin-driven\_product\_design\_framework</u>

<sup>&</sup>lt;sup>55</sup> <u>https://www.repository.cam.ac.uk/handle/1810/280207</u>

<sup>&</sup>lt;sup>56</sup> <u>https://www.sciencedirect.com/science/article/abs/pii/S0007850617300380</u>

<sup>&</sup>lt;sup>57</sup> https://ieeexplore.ieee.org/document/8424832

<sup>&</sup>lt;sup>58</sup> <u>https://www.cdbb.cam.ac.uk/system/files/documents/TheGeminiPrinciples.pdf</u>

#### Acknowledgements

The Authors would like to acknowledge the contribution received from Lorena Hernandez and Francesco Pignatelli, in the framework of their study on Digital Twins for the ELISE (European Location Interoperability Solutions for e-Government) project.

The Authors would also thank the EuroGEOSS and the European GEO High-level Working Group for their inputs on activities related to Digital Twins.

#### References

- BARRICELLI, B., CASIRAGHI, E., & FOGLI, D. (2019). A Survey on Digital Twin: Definitions, Characteristics, Applications, and Design Implications. *IEEE Access*, 7, 167653-167671.
- Benezeth, I. (2020, July). Personal communication to GEO European HLWG on Destination Earth.
- Fei, T., & Qinglin, Q. (2019). Make more Digital Twins. *Nature*, 573, 490-491.
- ISDE. (2020, Aug 26). 11th International Symposium on Digital Earth: Florence Declaration. Tratto da International Society for Digital Earth: http://www.digitalearth-isde.org/news/851
- ISO/IEC JTC 1. (2019). Technology Trend Report on Digital Twin. Geneva: ISO/IEC-JTC1.
- Moreno, R. (2020). Personal communication to GEO European HLWG on Destination Earth.
- Nilsson, S. (2020, July). Personal communication to GEO European HLWG on Destination Earth.
- Pirrone, N. (2020, July). Personal communication to GEO European HLWG on Destination Earth.
- Provenzale, A., & Basset, A. (2020, July 30). Personal communication to GEO European HLWG on Destination Earth.
- Schaap, D. (2020, June). Personal communication on ongoing activities relevant for Destination Earth.
- Schubert, C. (2020, July). Personal communication to GEO European HLWG on Destination Earth.
- Zerefos, C. (2020, July). Personal communication to GEO European HLWG on Destination Earth.

#### Glossary

AI	Artificial Intelligence
APIs	Application Programming Interfaces
BIM	Building Information Modeling
DE	Destination Earth
DT	Digital Twin
IEC	International Electrotechnical Commission
IEEE	Institute of Electrical and Electronics Engineers
юТ	Internet of Things
ISO	International Organization for Standardization
ML	Machine Learning
TEP	Thematic Exploitation Platform
W3C	World Wide Web Consortium

#### GETTING IN TOUCH WITH THE EU

#### In person

All over the European Union there are hundreds of Europe Direct information centres. You can find the address of the centre nearest you at: <u>https://europa.eu/european-union/contact\_en</u>

#### On the phone or by email

Europe Direct is a service that answers your questions about the European Union. You can contact this service:

- by freephone: 00 800 6 7 8 9 10 11 (certain operators may charge for these calls),
- at the following standard number: +32 22999696, or
- by electronic mail via: https://europa.eu/european-union/contact\_en

#### FINDING INFORMATION ABOUT THE EU

#### Online

Information about the European Union in all the official languages of the EU is available on the Europa website at: <a href="https://europa.eu/european-union/index\_en">https://europa.eu/european-union/index\_en</a>

#### **EU** publications

You can download or order free and priced EU publications from EU Bookshop at: <u>https://publications.europa.eu/en/publications</u>. Multiple copies of free publications may be obtained by contacting Europe Direct or your local information centre (see <u>https://europa.eu/european-union/contact\_en</u>).

## The European Commission's science and knowledge service

Joint Research Centre

#### JRC Mission

As the science and knowledge service of the European Commission, the Joint Research Centre's mission is to support EU policies with independent evidence throughout the whole policy cycle.



EU Science Hub ec.europa.eu/jrc

Market Description (1997) @EU\_ScienceHub

- f EU Science Hub Joint Research Centre
- in EU Science, Research and Innovation
- 📇 EU Science Hub

Publications Office of the European Union

doi:10.2760/430025

ISBN 978-92-76-25160-6